
Christchurch City Council and Matapopore

Victoria Street support



High Street partner



Takapūneke lead




Three projects






Victoria Street, Christchurch










High Street, Christchurch









Takapūneke, Banks Peninsula








What is behind what is built



High Street, Christchurch







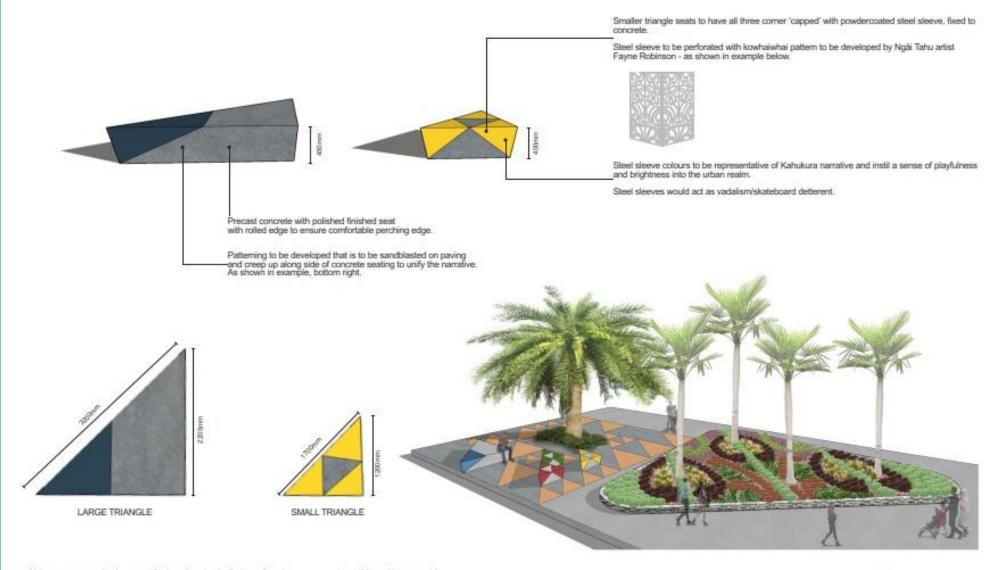
02 HIGH STREET STREETSCAPE

Location of Cultural Components: OVERVIEW 02



04 HIGH STREET STREETSCAPE

Cultural Component Details: SEATING AREAS



Note: measurements shown are for top of seat only. Bottom of seat measurements would need to account for degree of tapering from top to bottom to allow for comfortable perching angle.

Perspective showing arrangement of seats supported by paving pattern and existing heritage triangle.

Takapūneke, Banks Peninsula





TAKAPŪNEKE RESERVE - LANDSCAPE MASTER PLAN Approved Banks Peninsula Community Board 23 August 2021



PLAN NOTES

LEGEND

Existing vegetation - gully systems and existing vegetation to be enhanced with additional native planting and removal of weed species. Mature macrocarpa frees near the Beach road entrance to be removed at a later stage.

Existing grassed area to be retained.

Proposed ecological restoration planting.

Proposed native planting - low growing species to maintain views.

Existing wetland to be enhanced through weed removal and native planting.

-- Proposed palisade fencing to protect archaeological features.

Path type 1 - concrete or sealed 1.8m wide accessible path.

Path type 2 - compacted chip or crusher dust with timber edging and steps, 1.5m wide.

Park furniture (locations are only indicative).

* Archaeological feature (refer to the Takapüneke Conservation Report for details).

r = = 4 Stage one landscape concept - refer to page 10 for the Takapûneke Reserve landscape concept, and page 11 for the b = = 4 stage one planting plan.

Existing Akaroa sewage treatment plant.

Pou - located within Te Atutahi o Takapuneke.

Main entrance - waharoa structure with internal interpretation panels, seating, water element for cleansing, whariki
and other toi Maori teatures and reserve signage.

 Existing barracks building - to be restored and utilised as an interpretation / information experience which tells both the European and Ngii Tahu heritage of the site.

Proposed toilet block

Boardwalk entrance adjoining the existing

wetland.

Britomart Memorial.

Takarangi 3: Central seating area with pou.

Future parking for Red House.

Red House and existing garden and surrounds. Existing English character garden to be retained and managed.

Bushwalk - Integrated range of toi Māori, botanical markers, gathering places and interpretation with cultural values.

Takarangi 4: Central seating area with pou, and cleansing water element looking out to views. Look out and seating area.

Takarangi 2: Central seating area with integrated artwork.

Stanley Place entrance with vehicle drop off.

 Secondary entrance - defined by palisading, whariki and reserve signage.

Takarangi 1: Central seating area and pou (Pou tû te Raki o Te Maiharanui). Upper seating area with the view overlooking the harbour and to Onawe.

Main carpark - number of carparks to be confirmed to include bus park, with access to accessible path to takarangi 1.

Note - Track alignment is indicative only and subject to further investigation.

NOTES

Contractors to verify all dimensions on site prior to constraining work.

Contractors are responsible for confirming the location of all underground services on alle prior to commercing work.

Figured dimensional to be taken in preference to socied dimensions.

PROJECT

Takapüneke Reserve Landscape Master Plan Approved Banks Peninsula Community Board 23 August

CLIENT

Christchurch city council ISSUED; 25/08/21

Christchurch City Council

CONSULTANTS CONTACT US
On plus Rainlesses

Christianes Cay Church
|Scales NA. |
| Scales NA. |
| State NA. |
| Stat